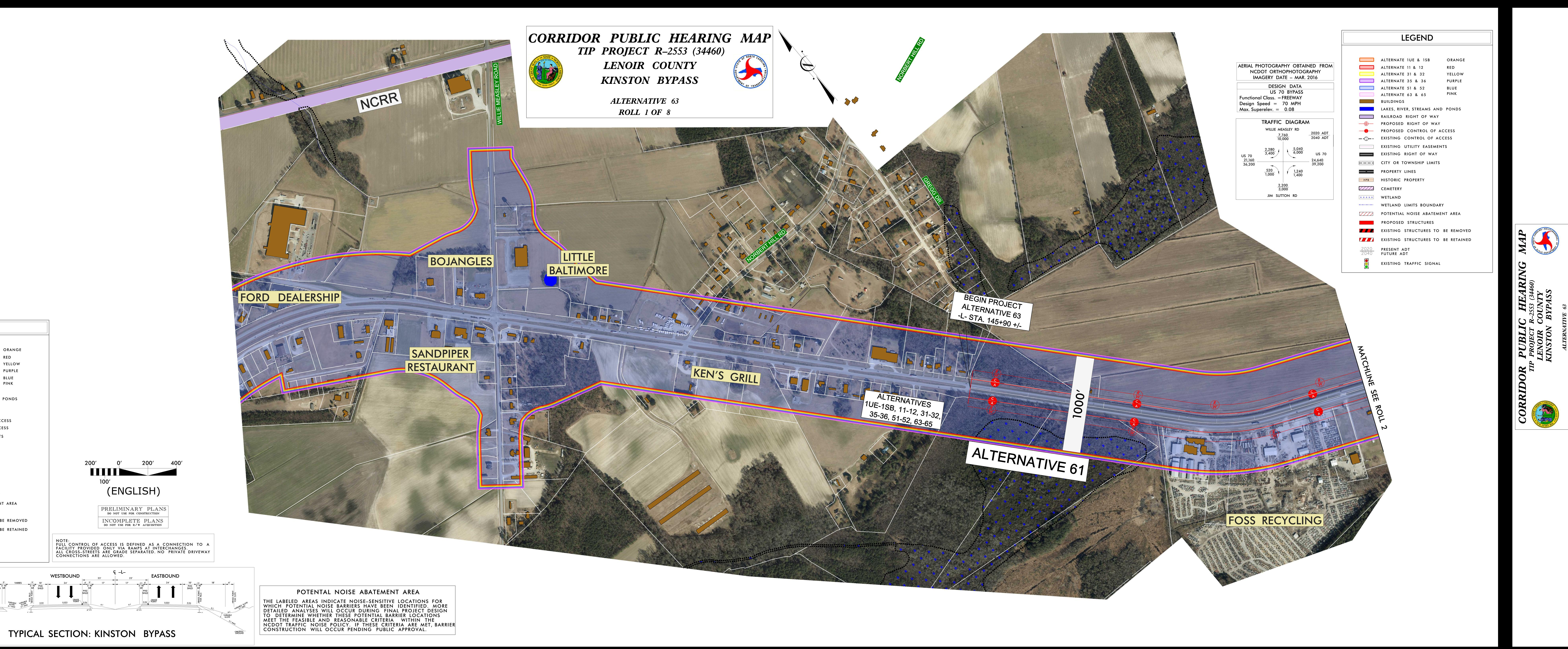



LEGEND

POTENTIAL NOISE ABATEMENT AREA

EXISTING STRUCTURES TO BE REMOVED

EXISTING STRUCTURES TO BE RETAINED



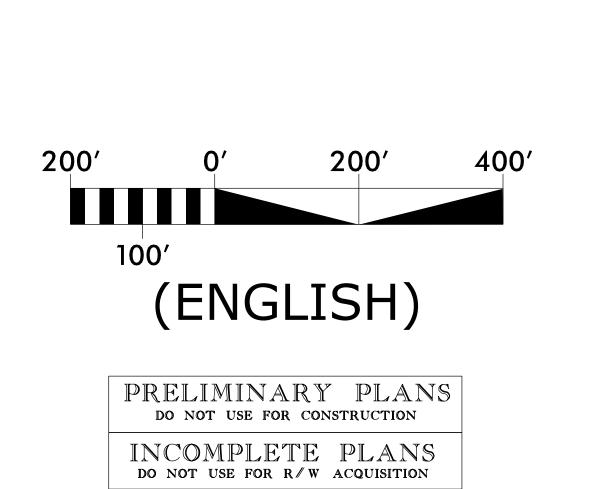


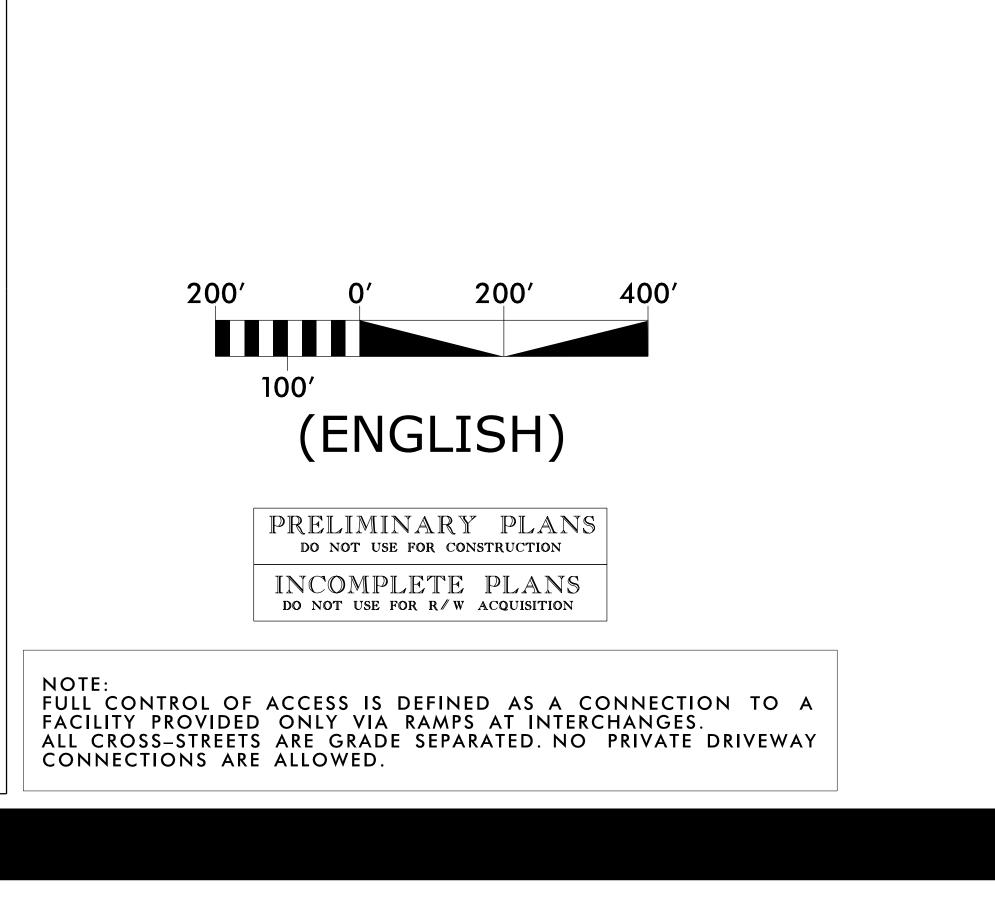


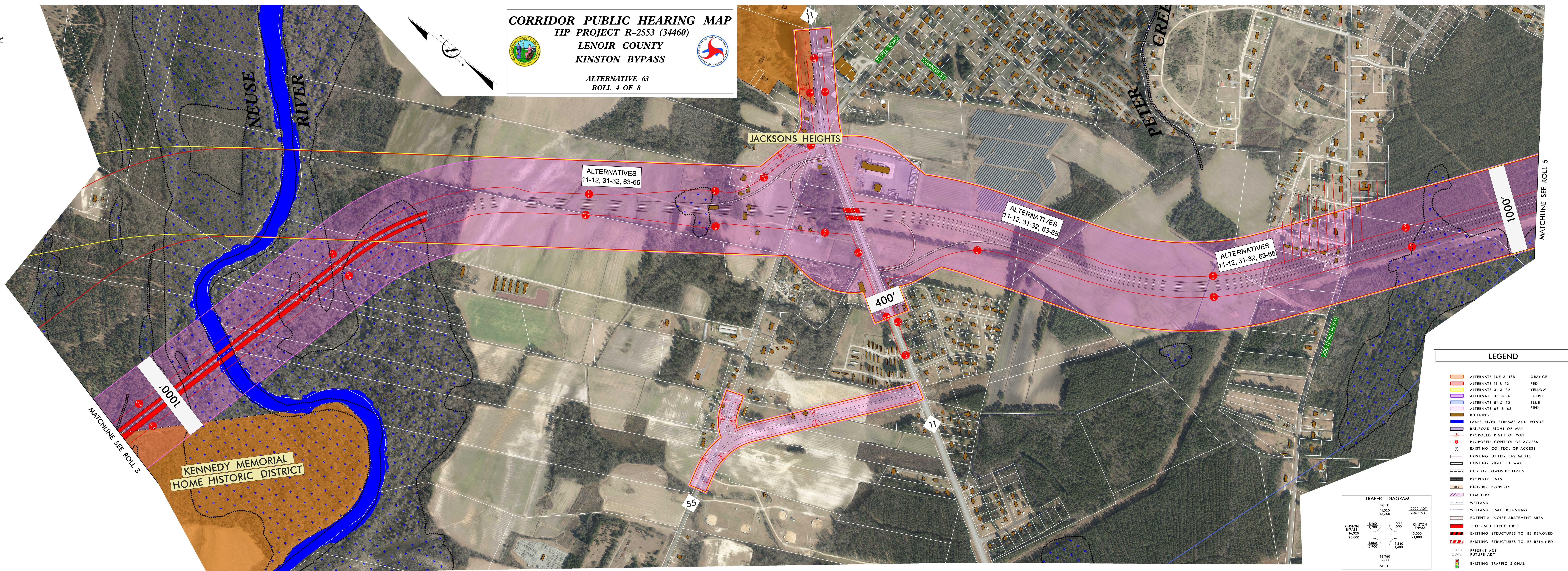


ALTERNATE 63 & 65 PINK LAKES, RIVER, STREAMS AND PONDS RAILROAD RIGHT OF WAY PROPOSED RIGHT OF WAY PROPOSED CONTROL OF ACCESS -- EXISTING CONTROL OF ACCESS EXISTING UTILITY EASEMENTS EXISTING RIGHT OF WAY ETTY OR TOWNSHIP LIMITS PROPERTY LINES HISTORIC PROPERTY CEMETERY WETLAND WETLAND LIMITS BOUNDARY POTENTIAL NOISE ABATEMENT AREA PROPOSED STRUCTURES EXISTING STRUCTURES TO BE REMOVED EXISTING STRUCTURES TO BE RETAINED 2020 PRESENT ADT 2040 FUTURE ADT


EXISTING TRAFFIC SIGNAL











ATAIL BY 630 · STATE OF

OOR PUBLIC HEARING MAP

TIP PROJECT R-2553 (34460)

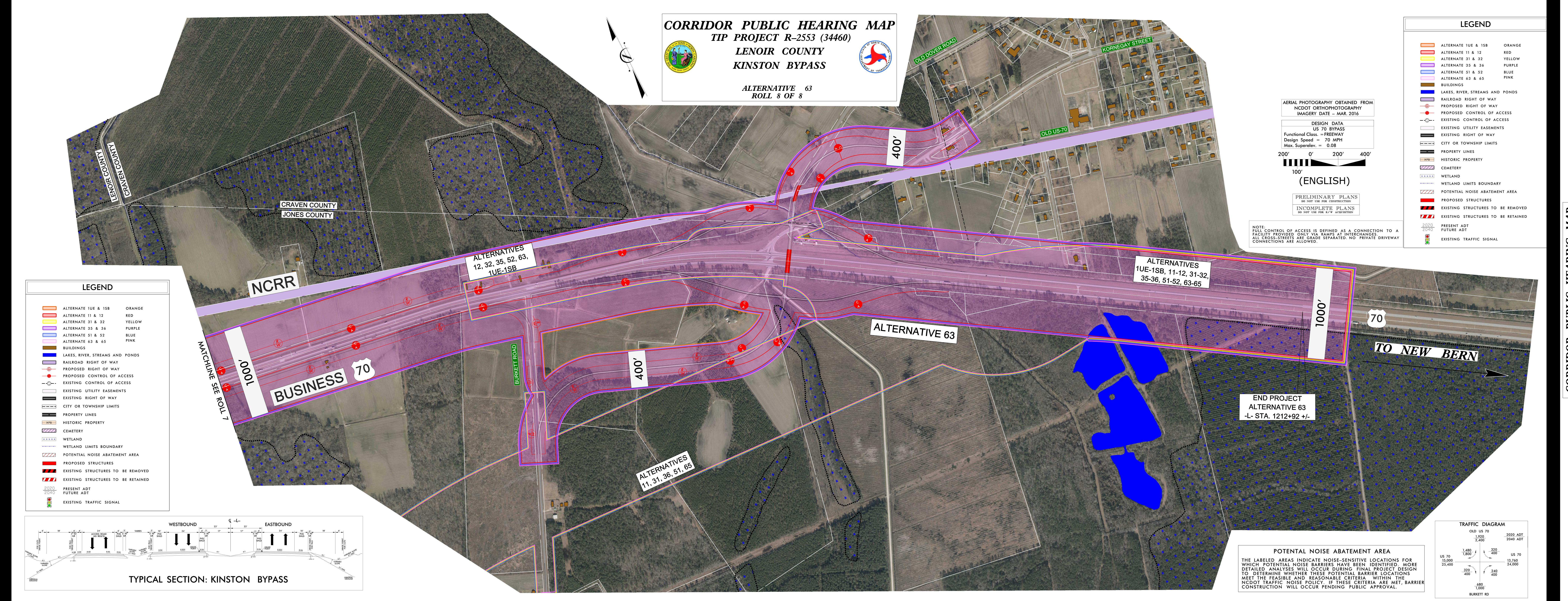
LENOIR COUNTY

KINSTON BYPASS

ALTERNATIVE 63

ROLL 6 OF 8





TON BYPASS

TERNATIVE 63

TP PROJECT R-255
LENOIR COU
KINSTON BYI
ALTERNATIVE 6

S THE STATE OF THE





